


Military Vehicle Mobility




Lockheed Martin, Derek Ward


Mobility Map without using SMAP data, Assuming soil 30% saturation







Mobility Map using SMAP data, With a continuum of soil moisture information

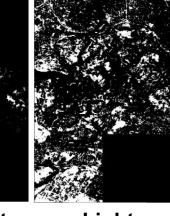


HumVee



ATV





Light Truck White denotes areas identified as GO mobility for 4 vehicle types.

With SMAP, we are better able to predict mobility of vehicles in Central Indonesia.

NATO Reference Mobility Model is the basis for the calculations.